

Homepage: https://jesphys.ut.ac.ir

Unveiling the Pasqale Avalanche: A Perilous Prehistoric Landslide Proximity to Tehran's Metropolis in Darband Valley, Iran

Ehteshami-Moinabadi, M. 1 1 | Feyzabadi, E. 1 | Nasiri, Sh. 2 |

- 1. Department of Sedimentary Basins and Petroleum, Faculty of Earth Sciences, Shahid Beheshti University, Tehran, Iran.
- 2. Department of Earth & Resources, School of Earth Sciences and Environment, University of Queensland, Brisbane, Australia.

Corresponding Author E-mail: m_ehteshami@sbu.ac.ir

(Received: 18 Dec 2023, Revised: 24 April 2024, Accepted: 21 May 2024, Published online: 15 March 2025)

Abstract

This research introduces the Pasqale rock/debris avalanche, an occurrence of a prehistoric landslide in the upstream region of Darband Valley in northern Tehran metropolitan area that is exemplified as an instance of a high-risk geohazard encountered near a metropolitan area. The initiation of the avalanche as a slide from a steep scarp with an elevation of approximately 3000 m nestled within Eocene volcanic rocks and tuff, is noted. The local geology and geomorphology of the Pasqale landslide are described in this paper, relying on topographical data, satellite imagery, and field observations. Through various considerations and the utilization of high-resolution satellite data, the total volume of the landslide is estimated to be 800,000 m³. Remarkably, the occurrence of this landslide is found to be influenced by intense fracturing and hydrothermal alterations of the Eocene pyroclastic rocks. Moreover, the seismic aspect of the region is emphasized, with particular attention given to the likelihood of a large earthquake being the most probable triggering factor for the Pasqale avalanche, originating from the Mosha or North Tehran faults. The significance of the cascading hazards that may be brought about following a major earthquake event in the northern Tehran metropolitan area is highlighted in this paper.

Keywords: Coseismic landslide, earthquake hazard, Central Alborz, Tehran, Pasqale.

1. Introduction

Landslide is the movement of a mass of rock. earth or debris down a mountain slope (Cruden, 1991). Landslides are natural phenomena that can cause disruption and damage to the built environment and human societies in their path. For example, landslides can damage the transportation routes and in mountain valleys, which is a source of considerable economic losses. Additionally, rapid landslides can lead to fatalities in local environments (e.g. Turner, 2018). Landslides constitute a significant geohazard in emerging mountainous regions globally, spanning from the Alp-Himalaya belt in Eurasia to the Andes in South America, as well as surrounding the mountain ranges of New Zealand (e.g., Glade, 2003; Crozier, 2005; Dortch et al., 2009; Hasegawa et al., 2009; Zerathe et al., 2014; Shoaei, 2014; Wood et al., 2015; Aslan et al., 2020; Grima et al., 2020; Delgado et al., 2020). Landslide volumes (V) exhibit remarkable diversity, ranging from a few hundred to several billion cubic meters, with

the latter being termed giant or mega landslides ($V > 10^8 \text{ m}^3$). Examples of Earth's largest terrestrial landslides include the Seimareh landslide in the Zagros (Shoaei and Ghayoumian, 1998), the 1792 Unzen-Mayuyama mega-slide in Japan (Wang et al., 2019), and the TsergoRi landslide in Nepal (Weidinger et al., 1996), among others.

Korup et al. (2007) conducted an extensive review of giant landslides, exploring their relationship with topography and erosion based on an analysis of 300 cases. Their findings revealed that nearly two-thirds of giant landslides occurred within the steepest 5% of land surfaces, predominantly in deeply incised valleys, along the peripheries of active mountain belts (i.e., fault-bounded fringes), and in volcanic arcs. These distributions align with regions characterized by elevated long-term erosion rates (~ 4 mm yr- 1), affirming the role of giant landslides in expedited mountain denudation. Significantly, the eroded landslide deposit is concentrated in the

Print ISSN: 2538-371X

Online ISSN: 2538-3906

Cite this article: Ehteshami-Moinabadi, M., Feyzabadi, E., & Nasiri, Sh. (2025). Unveiling the Pasqale Avalanche: A Perilous Prehistoric Landslide Proximity to Tehran's Metropolis in Darband Valley, Iran. *Journal of the Earth and Space Physics*, 50(4), 41-53. DOI: http://doi.org/10.22059/jesphys.2024.369468.1007579





Publisher: University of Tehran Press.
DOI: http://doi.org/10.22059/jesphys.2024.369468.1007579

slightest yet steepest sections of mountain belts and volcanic arcs.

Pánek et al. (2016) identified giant landslides in the Caspian Sea region of western Kazakhstan, where more than 100 slope failures mobilized volumes exceeding $10^8 \, \text{m}^3$, even along basal failure planes with gradients as low as ~5°. These events primarily occurred during Pleistocene Caspian Sealevel high stands or during the Holocene, as substantiated by C_{14} dating. They were characterized by lateral rock spreads involving competent limestones covering weak claystone beds.

Rowberry et al. (2023) recently compiled a database of giant landslides on volcanic islands, expanding our understanding of these phenomena. Pánek et al. (2012) introduced the seismic-induced giant Uspenskoye landslide in the Kuban River valley in the Northern Caucasus (Russia). This landslide is believed to have originated catastrophically as a rotational block slide combined earthflow. Subsequent Kuban River erosion of the landslide toe triggered secondary collapses, resulting in multiple rotational landslides. Strom and Wang (2022) conducted a comprehensive review of rockslides in Central Asia, describing several giant rock slides in the Pamir, Tien Shan, and Djungaria mountains triggered by large historical and instrumental earthquakes.

Despite the long history of geological investigations, giant landslides can sometimes present clear and readily identifiable features for experts. The Alborz Mountains in northern Iran constitute a ~2000 km long belt of folded Paleozoic to Cenozoic rocks, connecting the Caucuses and Hindukush mountains to the northwest and northeast, respectively. This polyorogenic folded belt, evolving during Cimmerian and Alpine orogeny, serves as the focus of active deformation and has witnessed significant historical and instrumental earthquakes.

Historical accounts and recent studies have underscored the pivotal role of coseismic landsliding in the Alborz Mountains, affecting both the belt's geomorphological evolution and its socioeconomic landscape. Nevertheless, many landslides in the Alborz Mountains remain to be studied, warranting further efforts to establish a comprehensive database. This paper introduces the Pasqale giant landslide, located on the upper slopes of the Darband Valley in the northern part of the Tehran metropolitan area, for the first time

2. Methods

Given the Pasqale landslide geohazard significance and proximity to Tehran, this study offers preliminary insights derived from field observations, satellite imagery, and GIS analysis. The measurements were based on field observations and analysis of high-resolution satellite data from Google Earth, Bing data and Sentinel satellite data. Topographic profiles and measurements were performed by preparing a Digital Elevation Model (DEM) of the slide zone that was generated using 1:25,000 topographic data with a contour interval of 10 m (Figures 1&2).

3. Observations

3-1. Geological setting and geomorphology of the Pasqale landslide

The Pasqale landslide is situated within the upper reaches of Darband Valley's, located north of Tehran, on the southern flanks of the Central Alborz Range (Figure 1a). The geological formations exposed throughout the entire landslide region and its associated deposits belong to the Eocene Karaj Formation. Figure 1b illustrates the broader geological context of the study area, adapted from the 1:100,000 geological map of Tehran (Emami et al., 1993). The upper levels of the slide zone, comprising the scarp and an exposed rupture surface, consist of dacitic to andesitic lava and rhyodacitic pyroclastic rock types (E1da). In the middle section of the landslide zone, the composition shifts to include dacitic to andesitic lava with tuff breccia (E1a) and andesitic to basaltic lava flow and breccia (E1b). Notably, these rock units exhibit varying degrees of alteration to the south of the slide zone.

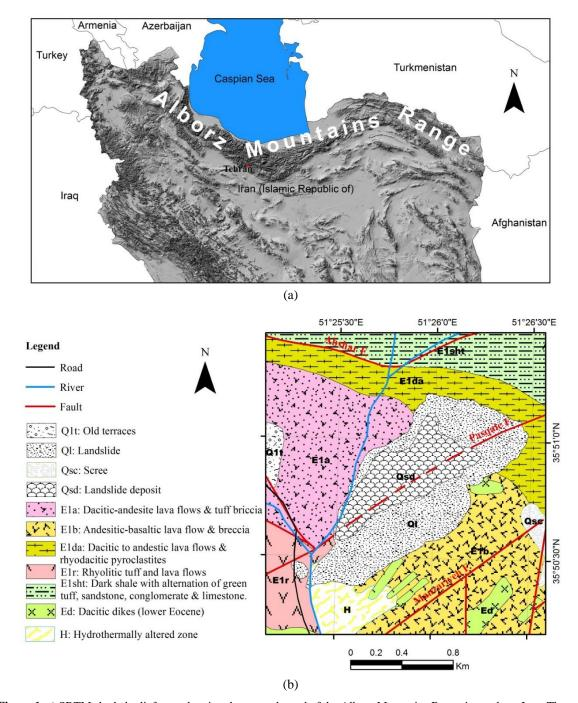


Figure 1. a) SRTM shaded relief map showing the general trend of the Alborz Mountains Range in northern Iran. The red dot shows the location of the area of study; b) Geology map of Pasqale study area in northern Tehran. The landslide district on the map includes volcanic rocks, green tuffs and shales from the Eocene Karaj Formation. The geology map was modified by Emami et al. (1993).

The topographic contrast between the upper levels of the landslide scarp (>3000 m) and the current level of the slide mass is about 1000 m. Figure 2b illustrates the spatial position of the slide zone with major fault strands and the location of four lines along with topographic profiles. Figure 2c provides the original topographic map used for making DEM. The plotted topographic profiles encompass one longitudinal and three transverse profiles

traversing the slide zone (Figure 3). The longitudinal profile (profile 1 in Figure 3) reveals a nearly vertical slope at higher levels of the slide zone, corresponding to the prominent Pasqale landslide scarp, with the surface of the rupture was only partially exposed. The transverse profiles 3 and 4 (Figure 3) capture secondary topographic undulations attributable to the slide body, including the slide deposits.

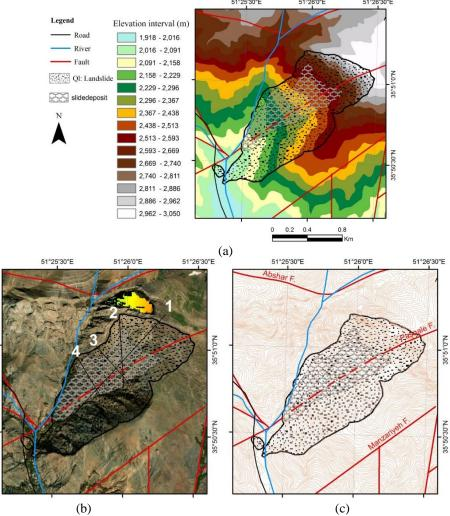


Figure 2. a- Digital elevation model (DEM) of the Pasqale landslide and surrounding area produced from 10-m interval topographic map using GIS. The boundary of the landslide zone and its deposit with major faults have been marked on the DEM; b- satellite image of the same area (Bing Images, 2023) on which the location of four topographic profiles (in Figure 3) is shown by white lines. c- Original topographic data that was used for DEM generation (achieved from National Cartographic Center of Iran).

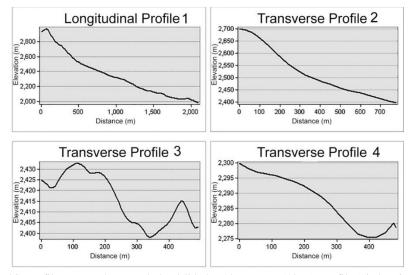


Figure 3. Topographic profiles across the Pasqale landslide based on DEM (10 m); profile 1 is longitudinal and 3 others are transverse. Locations of topographic profiles are shown in Figure 2b by white lines. The horizontal axes of profiles show the distance (m) from the starting points of profiles that marked by their profile numbers in Figure 2b. In Profile 1, note the higher slope gradient in the upper scarp; the topographic difference between the transverse profiles (profiles 2, 3 and 4) is mainly due to the accumulation of slide deposits.

While Figures 1b and 2 delineate the major fault strands in the study area, Figures 4a and 4b depict a densely fractured system within the exposed rocks of the uppermost segment of the original rock mass. Figure 4a provides an on-site view of the primary scarp (MS) and the exposed surface of rupture (SOR) of the Pasqale landslide. Conversely, Figure 4b presents an annotated satellite image of the region (Bing, 2023), revealing densely fractured rock units in the northern portion. The Pasqale landslide was initiated from the north and northeast slopes of the Darband Valley, as indicated by the arrows in Figure

4b. However, it remains reasonable that the Darband Valley may have experienced prior landslides from other slopes, necessitating a geophysical survey to ascertain basal rock mass variations beneath the current Pasqale slide deposits.

3-2. Rough estimation of landslide volume

Estimating the volume of the Pasqale landslide is challenging because of the absence of original topographic data predating the landslide event and limited subsurface information from the slide deposit.


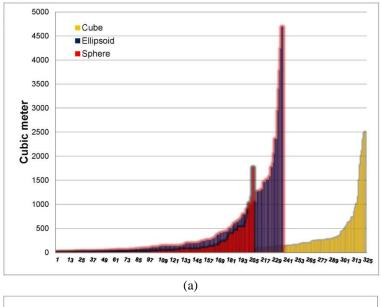


Figure 4. a) Field photograph of the Main scarp (MS) and Surface of Rupture (SOR) of the Pasqale landslide; topographic height at the top of the main scarp is ~2980 m.; b) photomap of the Pasqale landslide prepared by the satellite image from Google Earth (2023) that shows the boundary of slide deposit (white polygon), movement direction (white arrows) and slide surface; c) a sample of satellite image with high spatial resolution provided by Bing (2023) that was used for measuring the size of rock blocks; d) field photograph showing the panorama view of slide body in which rock blocks are variable is size. The slide deposit is bounded by tall white poplar trees (Sepidar in Persian, Populus alba).

Nonetheless, obtain preliminary to a rough estimation of the landslide volume, volumetric measurements of exposed rock blocks on the surficial slide deposit were conducted using high-resolution satellite images and GIS (Figures 4c and 4d). Using this approach, rock blocks can be classified as cube, spherical, or ellipsoid shapes. While satellite images are inherently two-dimensional, certain assumptions were made to estimate rock block volumes. Specifically, measurements were taken for the long and minor axes for cube and ellipsoid shapes, with the third axis considered equivalent to the middle axis. For spherical rock blocks, only the radius was required for volume calculations. While this method is approximated, it provides an estimate of rock block volumes. Figure 5a illustrates the share and volume size distribution of the measured rock blocks within the Pasqale landslide deposit, categorized by their shape (spherical, cube, and ellipsoid). Figure offers comparative histograms of the volume-size distributions for different rock block types. The data reveals that cube-shaped rock blocks predominate in terms of occurrence, whereas ellipsoid contribute shapes to larger blocks. Classification by size indicates that small to medium cubes and small spherical rock blocks are more common. In contrast, ellipsoid rock blocks feature are more prominent in the larger block category.



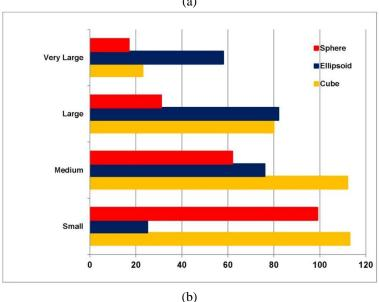


Figure 5. a) shape and volume size distribution of the measured rock blocks of the Pasqale landslide deposit by their type (spherical, cube and ellipsoid); b) comparative histogram of the volume size distribution of measured rock blocks.

The roughly estimated volume of the surficially exposed rock blocks within the Pasqale landslide is approximately ~200,000 m³. Currently, the timing of the Pasqale landslide remains undetermined, and the extent of fine-grain slide deposits that fluvial processes may have eroded remains uncertain. However, various observations, such as the presence of thriving vegetation around the deposit (Figure 4d), the distinct surface rupture, and known cascades along the flowing Darband River, suggest that the landslide likely occurred during the Holocene. Nevertheless, it is reasonable to assume that a substantial portion of the slide deposit has been eroded, while a significant proportion of fine-grained deposits remain. The erosion time series of landslide deposits is related to several factors such as climate, local topographic condition, lithology, size, and cohesion of slide mass, proximity to the river and fluvial system etc. The true measurement of the time series requires profound interdisciplinary studies on landscape evolution with geochemical analysis, dating, and provenance or fingerprinting studies of slide deposits (e.g. Chang and Zhang, 2010; Gan et al., 2018; Del Vecchio et a., 2018; Chen et al., 2022). However, in various cases for landslides deposits are dated back to several hundreds to more than 1000 years ago, between 10 and 30% of slide deposits still remained uneroded (Del Vecchio et al., 2018; Chen et al., 2022; Koshimizu and Uchida, 2023). Consequently, the estimated volume of the debris mass may be between four and six times the measured volumes of rock blocks. Accordingly, the total roughlyestimated volume of the Pasqale landslide ranges from 800,000 to $1,400,000 \pm 200,000$ m³. Of course, this amount is the total volume before the start of the erosion. Therefore, it is possible that the current value of the volume of the landslide mass is 800,000 cubic meters.

4. Discussion

The Pasqale landslide, introduced for the first time in this study, is a substantial landslide situated within the Darband Valley on the southern slopes of the Central Alborz Mountains. The slide zone primarily comprises weathered and altered volcanic rocks and tuff belonging to the Eocene Karaj Formation. Notably, the slope gradient between the slide scarp and the toe is

remarkably steep, with an elevation difference of approximately 1000 m. The Darband Valley may have a history of older landslides, thus representing a paleolandslide zone that warrants further investigation. Extensive fracturing of higher slopes of the landslide area provided the required condition for disintegration of rock blocks, where several sets of fractures intersect with each other (Figure 6).

At this stage, we estimate the volume of the Pasqale landslide to range from 800,000 to $1,400,000 \pm 200,000$ m³. While the Pasqale landslide does not meet the criteria of a giant landslide, it can still be reasonably classified as a large-scale landslide. Based on observations of the exposed sliding surface, the high steep gradient, and the overall morphology, it is inferred that the Pasqale landslide was likely initiated as a rock-debris slide. However, it experienced a transition to a rock/debris avalanche due to the following key observations:

- The exposed slide surface discontinues downward (Figure 4a), indicating that the slide body is entirely detached from the slide surface after minimal movement.
- Of greater significance, rock blocks of considerable size, comparable to the dimensions of a room or small building and evaluating several hundred tons, were pushed several kilometers from their original positions. Such events align with the characteristics of rock avalanches, which are recognized globally as coseismic landslides (e.g., Keefer, 1984; Jibson et al., 2006; Dunning et al., 2007). Rock avalanches are among the most common types of fatal landslide in the Alborz and Zagros regions (Roberts and Evans, 2013; Ehteshami-Moinabadi, 2019; Gutiérrez et al., 2023).

As previously mentioned, Korup et al. (2007) identified that nearly two-thirds of giant landslides are concentrated within the steepest 5% of land surfaces, particularly in deeply incised valleys, along the peripheries of active mountain belts (fault-bounded fringes), and in volcanic arcs. The conditions prevailing in the Darband Valley, characterized by its steep and deeply incised terrain, align with the criteria observed for giant landslides.

From an active tectonic and seismotectonic perspective, the Mosha and North Tehran faults represent two major seismic faults that

have experienced historical and pre-historical large earthquakes (M>7.0) (Fig 7). These faults are located north and south of the study area, respectively (e.g., Berberian and Yeats, 1999, 2001, 2017; Ritz et al., 2012; Talebian et al., 2016). While a detailed discussion of the seismotectonic aspects of the region is beyond the scope of this paper due to length

constraints, interested readers are directed to the aforementioned references and additional works such as Berberian et al. (1985), Landgraf et al. (2009), Solaymani-Azad et al. (2011), Ghassemi et al. (2014), Solaymani-Azad (2023), Ehteshami-Moinabadi and Nasiri (2023), and Ehteshami-Moinabadi et al. (2023).



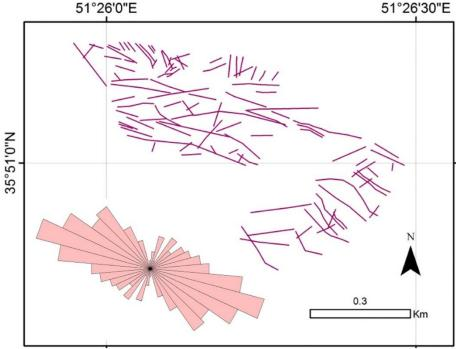


Figure 6. A more detailed map of fracture distribution on the top portion of the Pasqale landslide with the rose diagram showing several sets of available fractures that are more frequently ~E-W. The intersection fracture sets provided suitable condition of rock blocks to destabilize.

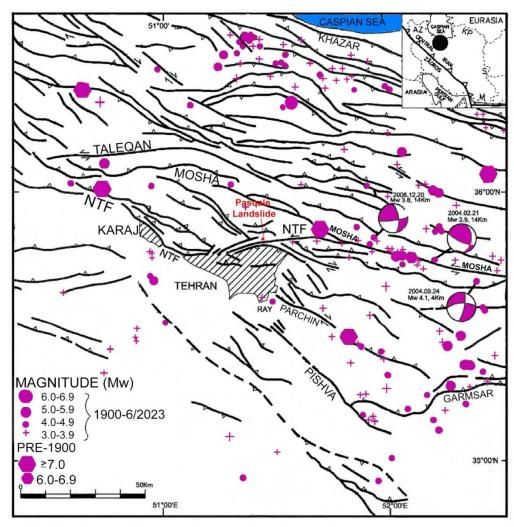


Figure 7. A map showing the historical and instrumental seismicity of the Tehran region and surrounding area; instrumental seismic data achieved from Iranian Seismological Center. Historical seismicity and faults based on Berberian and Yeats (2017). The location of Pasqale Landslide is marked by a red triangle.

Given the well-established relationship between earthquakes and large landslides in the Alborz Mountains (e.g., Berberian et al., 1992; Zare, 1993; Asadi and Zare, 2014; Ghobadi et al., 2017; Ehteshami-Moinabadi and Nasiri, 2019), and considering the proximity of the North Alborz and Mosha faults to the Pasqale landslide, it is reasonable to assert that an earthquake represents the most probable triggering mechanism for this landslide. Further research and investigation are essential to refine our understanding of the specific seismic conditions and factors that led to the initiation of the Pasqale landslide.

5. Conclusion

In conclusion, the Pasqale landslide represents a significant prehistoric event characterized as a large rock/debris avalanche originating from a slide in the upper reaches of Darband Valley, located north of Tehran. The rough estimated volume of this landslide falls within the range of 800,000 to $1,400,000 \pm 200,000$ m³. Notably, the composition of thrown rock blocks varies in size, ranging from a few cubic meters to several hundreds of cubic meters, with some exceptionally large blocks.

The geological components contributing to this event primarily comprise volcanic rocks and tuff, characterized by intense fracturing. In addition, the upper surface of the landslide exhibits a near-vertical slope. Moreover, the Darband Valley exhibits features consistent with the potential occurrence of paleolandslides, warranting further investigation.

From a seismotectonic viewpoint, the study area is identified as an active area. In this context, the most plausible triggering factor for the Pasqale landslide is a significant earthquake originating from either the Mosha or North Tehran faults. This observation

underscores the significance of the Pasqale landslide as an illustrative example of the hazards associated with coseismic mass movements in the northern vicinity of the Tehran metropolitan area. The implications of such events on the safety and preparedness of this densely populated urban region are of paramount concern, highlighting the need for continued research and assessment in geohazard mitigation and disaster management.

Funding

This paper is the result of the author studies funded both personally and partly from an M.E. grant of Shahid Beheshti University.

Author contributions

All authors contributed to the study conception and design. Material preparation, data collection and analysis were performed by [Mohsen Ehteshami-Moinabadi] and [Elahe Feizabadi]. The first draft of the manuscript was written by Mohsen Ehteshami-Moinabadi] and all commented on previous versions of the manuscript. Shahram Nasiri read the draft and made contributions on final revisions. The original idea for the landslide was inspired by Mohsen Ehteshami-Moinabadi and Shahram Nasiri. All authors have read and approved the final manuscript.

Acknowledgment

The authors greatly appreciated the three anonymous reviews for their valuable comments. Great thanks for Dr. A.A. Bidokhti, the Editor in-Chief and Dr. M. Nabi-Bidhendi, the Director in-Charge of the Journal of Earth and Space Physics for handling the paper during the review process and the helpful comments.

References

- Emami, M.H., Amini, B., Jamshidi, K., & Afsharyanzadeh, A.M. (1993). Geology map of Tehran (1:100000). Geological Survey of Iran, Tehran.
- Asadi, Z., & Zare, M. (2014). Estimating magnitudes of prehistoric earthquakes and seismic capability of fault from landslide data in Noor valley (central Alborz, Iran). *Natural Hazards*, 74, 445-461. https://doi.org/10.1007/s11069-014-1186-4.

- Aslan, G., Foumelis, M., Raucoules, D., De Michele, M., Bernardie, S., & Cakir, Z. (2020). Landslide mapping and monitoring using persistent scatterer interferometry (PSI) technique in the French Alps. *Remote Sensing*, 12(8), 1305. https://doi.org/10.3390/rs12081305.
- Berberian, M., Qorashi, M., Arzhangravesh, B., & Mohajer-Ashjai, A. (1985). Recent Tectonics, seismotectonics and earthquake-fault hazard study of the Greater Tehran region. Geological Survey of Iran, 56, 316.
- Berberian, M., Qorashi, M., Jackson, J.A., Priestley, K., & Wallace, T. (1992). The Rudbar-Tarom earthquake of 20 June 1990 in NW Persia: preliminary field and seismological observations, and its tectonic significance. *Bulletin of Seismological Society of America*, 82(4), 1726-1755.
- https://doi.org/10.1785/BSSA0820041726 Berberian, M., & Yeats, R.S. (1999). Patterns of historical earthquake rupture in the Iranian Plateau. *Bulletin of Seismological Society of America*, 89(1), 120-139. https://doi.org/10.1785/BSSA0890010120
- Berberian, M., & Yeats, R.S. (2001). Contribution of archaeological data to studies of earthquake history in the Iranian Plateau. *Journal of Structural Geology*, 23(2-3), 563-584. https://doi.org/10.1016/S0191-8141(00)00115-2.
- Berberian, M., & Yeats, R.S. (2017). Tehran: An earthquake time bomb. In: Sorkhabi R (Ed) Tectonic Evolution, Collision, and Seismicity of Southwest Asia: In Honor of Manuel Berberian's Forty-Five Years of Research Contributions. *GSA Special Publication*, 525. https://doi.org/10.1130/2016.2525(04).
- Chang, D.S., & Zhang, L.M. (2010). Simulation of the erosion process of landslide dams due to overtopping considering variations in soil erodibility along depth. *Natural Hazards and Earth System Sciences*, 10(4), 933-946. https://doi.org/10.5194/nhess-10-933-2010.
- Chen, C.M., Shyu, J.B.H., Tsui, H.K., & Hsieh, Y.C. (2022). Preservation and transportation of large landslide deposits under decadal and millennial timescales in the Taiwan orogenic belt. *Geomorphology*,

- 415, 108402. https://doi.org/10.1016/j.geomorph.2022.1 08402.
- Crozier, M.J. (2005). Multiple-occurrence regional landslide events in New Zealand: hazard management issues. *Landslides*, 2(4), 247-256. https://doi.org/10.1007/s10346-005-0019-7.
- Cruden, D., (1991). A simple definition of a landslide. *Bulletin of Engineering Geology and the Environment*, 43(1), 27. https://doi.org/10.1007/BF02590167.
- Delgado, F., Zerathe, S., Audin, L., Schwartz, S., Benavente, C., Carcaillet, J., Bourlès, D.L., Aster Team. (2020). Giant landslide triggerings and paleoprecipitations in the Central Western Andes: The aricota rockslide dam (South Peru). *Geomorphology*, 350, 106932. https://doi.org/10.1016/j.geomorph.2019.106932.
- Del Vecchio, J., Lang, K.A., Robins, C.R., McGuire, C., & Rhodes, E., (2018). Storage and weathering of landslide debris in the eastern San Gabriel Mountains, California, USA: implications for mountain solute flux. *Earth Surface Processes and Landforms*, 43(13), 2724-2737. https://doi.org/10.1002/esp.4427.
- Dortch, J.M., Owen, L.A., Haneberg, W.C., Caffee, M.W., Dietsch, C., & Kamp, U. (2009). Nature and timing of large landslides Himalaya in the and Transhimalaya of northern India. Quaternary Science Review, 28(11-12), 1037-1054. https://doi.org/10.1016/j.quascirev.2008.0 5.002.
- Dunning, S.A., Mitchell, W.A., Rosser, N.J., & Petley, D.N. (2007). The Hattian Bala rock avalanche and associated landslides triggered by the Kashmir Earthquake of 8 October 2005. *Engineering Geology*, 93(3-4), 130-144. https://doi.org/10.1016/j.enggeo.2007.07.003.
- Ehteshami-Moinabadi, M., & Nasiri, S. (2019). Geometrical and structural setting of landslide dams of the Central Alborz: a link between earthquakes and landslide damming. *Bulletin of Engineering Geology and Environment*, 78, 69-88. https://doi.org/10.1007/s10064-017-1021-8.

- Ehteshami-Moinabadi, M., & Nasiri, S. (2023). A critique review and update of the earthquake surface fault rupture hazard in the northern zone of Tehran metropolis, Iran (No. EGU23-3749). Copernicus Meetings. https://doi.org/10.5194/egusphere-egu23-
- Ehteshami-Moinabadi, M., Nasiri, S., Saket, A., & Moradi, G.F., (2023). A critique on the problem of the fault zone regulatory act in Iran, an overview of the surface rupture hazard caused by earthquake faulting in the northern zone of Tehran metropolis, Central Alborz, Iran. *Researches in Earth Sciences*, 14(4), 148-170. https://doi.org/10.48308/esrj.2023.103821
- Gan, F., He, B., & Wang, T. (2018). Water and soil loss from landslide deposits as a function of gravel content in the Wenchuan earthquake area, China, revealed by artificial rainfall simulations. *Plos One*, 13(5), e0196657. https://doi.org/10.1371/journal.pone.0196657
- Ghassemi, M.R., Fattahi, M., Landgraf, A., Ahmadi, M., Ballato, P., & Tabatabaei, S.H. (2014). Kinematic links between the eastern Mosha fault and the North Tehran fault, Alborz range, northern Iran. *Tectonophysics*, 622, 81-95. https://doi.org/10.1016/j.tecto.2014.03.00
- Ghobadi, M.H., Firuzi, M., & Noorzad, A. (2017). A large-scale landslide and related mechanism: a case study in the Qazvin–Rasht freeway, Iran. *Environmental Earth Sciences*, 76, 1-15. https://doi.org/10.1007/s12665-017-6815-2.
- Glade, T. (2003). Landslide occurrence as a response to land use change: a review of evidence from New Zealand. *Catena*, 51(3-4), 297-314. https://doi.org/10.1016/S0341-8162(02)00170-4.
- Grima, N., Edwards, D., Edwards, F., Petley, D., & Fisher, B. (2020). Landslides in the Andes: Forests can provide cost-effective landslide regulation services. *Science of Total Environment*, 745, 141128. https://doi.org/10.1016/j.scitotenv.2020.141128.
- Hasegawa, S., Dahal, R.K., Yamanaka, M., Bhandary, N.P., Yatabe, R., & Inagaki, H.

029.

- (2009). Causes of large-scale landslides in the Lesser Himalaya of central Nepal. *Environmental Geology*, 57, 1423-1434. https://doi.org/10.1007/s00254-008-1420-z.
- Jibson, R.W., Harp, E.L., Schulz, W., & Keefer, D.K. (2006). Large rock avalanches triggered by the M 7.9 Denali Fault, Alaska, earthquake of 3 November 2002. *Engineering Geology*, 83(1-3), 144-160. https://doi.org/10.1016/j.enggeo.2005.06.
- Keefer, D.K. (1984). Rock avalanches caused by earthquakes: source characteristics. *Science*, 223(4642), 1288-1290. https://doi.org/10.1126/science.223.4642. 1288.
- Korup, O., Clague, J.J., Hermanns, R.L., Hewitt, K., Strom, A.L., & Weidinger, J.T. (2007). Giant landslides, topography, and erosion. *Earth and Planetary Science Letters*, 261(3-4), 578-589. https://doi.org/10.1016/j.epsl.2007.07.025
- Koshimizu, K.I., & Uchida, T. (2023) Time-Series Variation of Landslide Expansion in Areas with a Low Frequency of Heavy Rainfall. *Geosciences*, 13(10), 314. https://doi.org/10.3390/geosciences13100 314
- Landgraf, A., Ballato, P., Strecker, M.R., Friedrich, A., Tabatabaei, S.H., & Shahpasandzadeh, M. (2009). Faultkinematic and geomorphic observations along the North Tehran Thrust and Mosha Fasham Fault, Alborz mountains Iran: implications for fault-system evolution and interaction in a changing tectonic regime. Geophysical Journal International, 177(2),676-690. https://doi.org/10.1111/j.1365-246X.2009.04089.x.
- Pánek, T., Šilhán, K., Hradecký, J., Strom, A.,
 Smolková, V., & Zerkal, O. (2012). A
 megalandslide in the Northern Caucasus foredeep (Uspenskoye, Russia):
 Geomorphology, possible mechanism and age constraints. *Geomorphology*, 177, 144-157.
 - https://doi.org/10.1016/j.geomorph.2012.0 7.021.
- Pánek, T., Korup, O., Minár, J., & Hradecký, J. (2016). Giant landslides and highstands of the Caspian Sea. *Geology*, 44(11), 939-942. https://doi.org/10.1130/G38259.1.

- Ritz, J.F., Nazari, H., Balescu, S., Lamothe, M., Salamati, R., & Ghassemi, A. (2012). Paleoearthquakes of the past 30000 years along the North Tehran Fault (Iran). *Journal of Geophysical Research: Solid Earth*, 117(B6). https://doi.org/10.1029/2012JB009147.
- Roberts, N.J., & Evans, S.G., (2013). The gigantic Seymareh (Saidmarreh) rock avalanche, Zagros Fold–Thrust Belt, Iran. *Journal of the Geological Society*, 170(4), 685-700.https://doi.org/10.1144/jgs2012-090
- Rowberry, M., Klimeš, J., Blahůt, J., Balek, J., & Kusák, M. (2023). *A global database of giant landslides on volcanic islands*. Springer: Cham. 295-304. https://doi.org/10.1007/978-3-031-16898-7-22.
- Shoaei, Z. (2014). Mechanism of the giant Seimareh Landslide, Iran, and the longevity of its landslide dams. *Environmental Earth Science*, 72, 2411-2422. https://doi.org/10.1007/s12665-014-3150-8
- Shoaei, Z., & Ghayoumian, J., (1998). Seimareh landslide, the largest complex slide in the world. In Morre, D. and Hunger, O (Eds.) Engineering Geology: A global view from the Pacific Rim. A.A. Balkema, 1337-1342.
- Solaymani-Azad, S. (2023). Active seismogenic faulting in the Tehran Region, north of Iran; state-of-the-art and future seismic hazard assessment prospects. *Tectonophysics*, 856, 229843. https://doi.org/10.1016/j.tecto.2023.22984
- Solaymani-Azad, S., Ritz, J.F., & Abbassi, M.R. (2011). Left-lateral active deformation along the Mosha–North Tehran fault system (Iran): Morphotectonics and paleoseismological investigations.
- Strom, A., & Wang, G. (2022). Some Earthquake-Induced Rockslides in the Central Asia Region. Springer: Singapore. 143–168. https://doi.org/10.1007/978-981-19-6597-5_6 143-168.
- Talebian, M., Copley, A.C., Fattahi, M., Ghorashi, M., Jackson, J.A., Nazari, H., Sloan, R.A., & Walker, R.T. (2016). Active faulting within a megacity: the geometry and slip rate of the Pardisan thrust in central Tehran, Iran. *Geophysical*

- supplements to the monthly notices of the Royal Astronomical Society, 207(3), 1688-1699. https://doi.org/10.1093/gji/ggw347.
- Turner, A.K., (2018). Social and environmental impacts of landslides. *Innovative Infrastructure Solutions*, 3, 70. https://doi.org/10.1007/s41062-018-0175-y
- Wang, J., Ward, S.N., & Xiao, L. (2019). Tsunami Squares modeling of landslide generated impulsive waves and its application to the 1792 Unzen-Mayuyama mega-slide in Japan. *Engineering Geology*, 256, 121-137. https://doi.org/10.1016/j.enggeo.2019.04. 020.
- Weidinger, J.T., Schramm, J.M., & Surenian, R. (1996). On preparatory causal factors, initiating the prehistoric Tsergo Ri landslide (Langthang Himal, Nepal). *Tectonophysics*, 260(1-3), 95-107.

- https://doi.org/10.1016/0040-1951(96)00078-9.
- Wood, J.L., Harrison, S., & Reinhardt, L. (2015). Landslide inventories for climate impacts research in the European Alps. *Geomorphology*, 228, 398-408. https://doi.org/10.1016/j.geomorph.2014.0 9.005.
- Zare, M. (1993). Macrozonation of landslides for the Manjil, Iran 1990 earthquake. International Conference on Case Histories in Geotechnical Engineering. 14.
- Zerathe, S., Lebourg, T., Braucher, R., & Bourlès, D. (2014). Mid-Holocene cluster of large-scale landslides revealed in the Southwestern Alps by 36Cl dating. Insight on an Alpine-scale landslide activity. *Quaternary Science Review*, 90, 106-127. https://doi.org/10.1016/j.quascirev.2014.0 2.015.